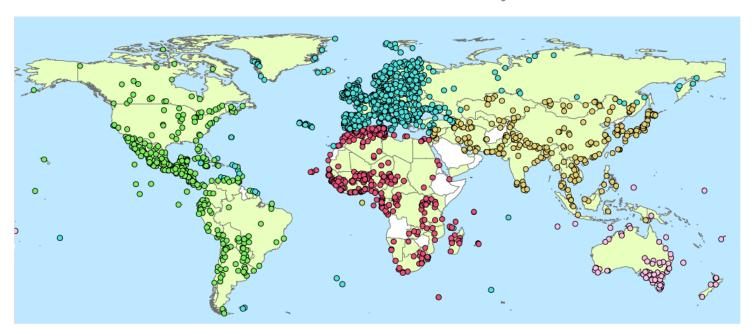


Towards a new Ramsar Sites Information Service

STRP17, 26 February 2013



Alexia Dufour Regional Affairs Officer

A top priority...



... Ramsar core business

... Ramsar shop window

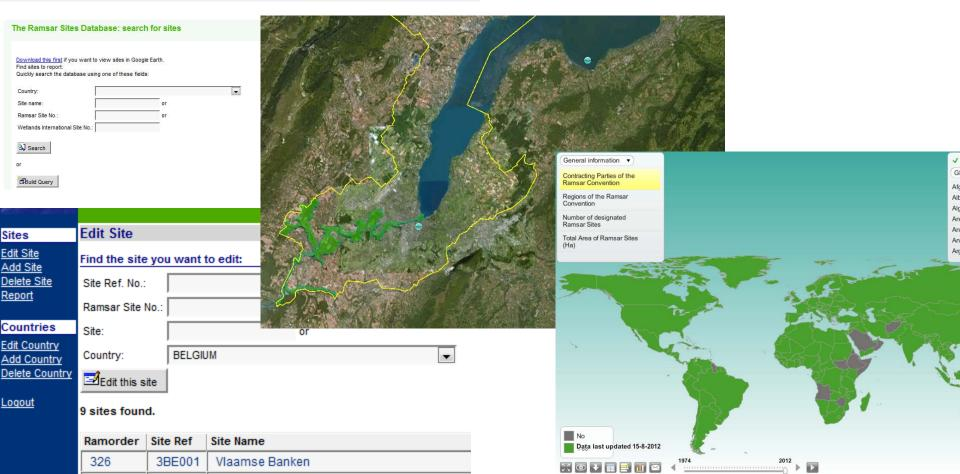
... Resolution XI.8

The success depends on ALL OF US!

Our "data house" today



Ramsar Wetlands International	Ramsar	Sites Information S	ervice
Ramsar Sites Informat	ion Service Database	GIS & Maps Statistics Tools for Parties	Search



Our "data house" today





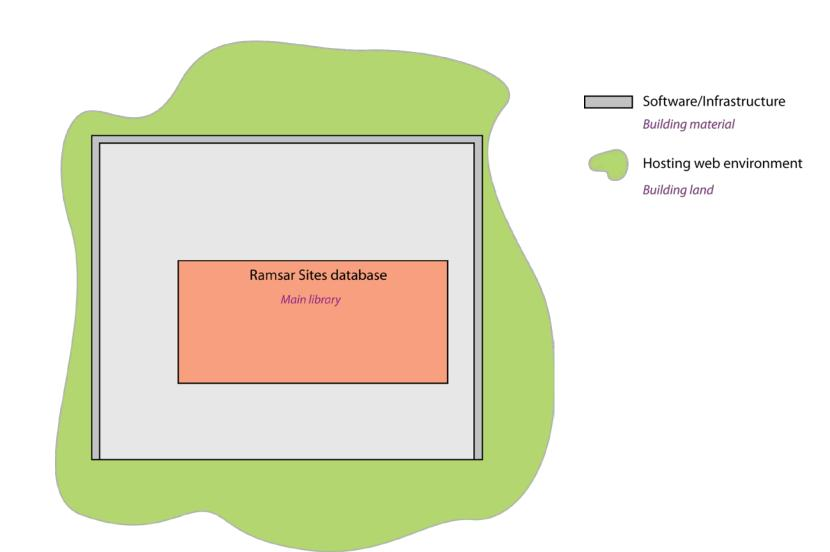
platform/hosting

Our data house tomorrow?

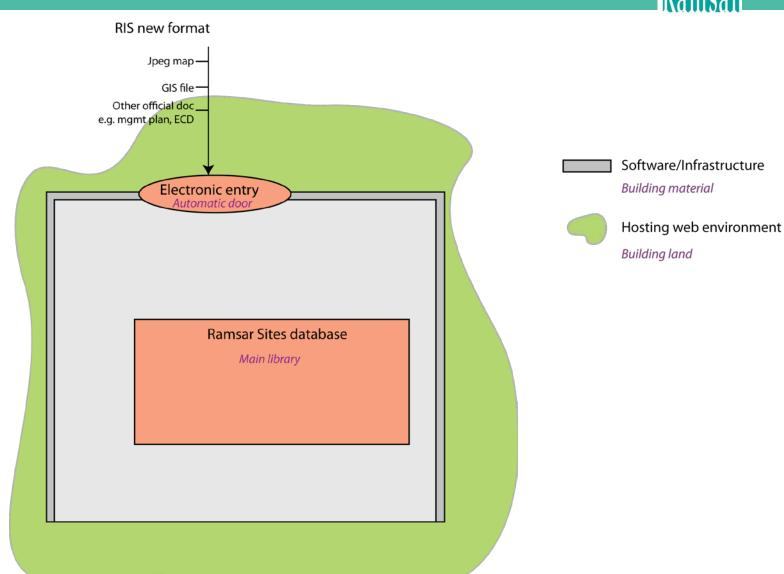




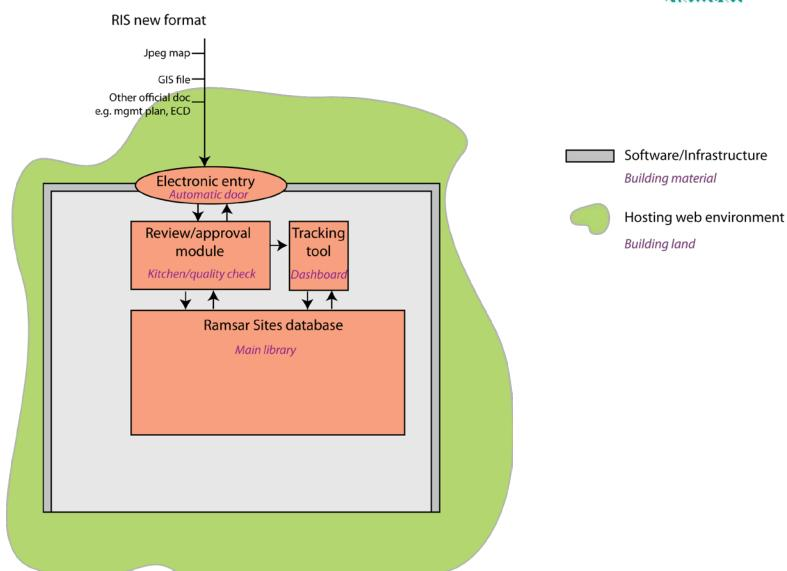




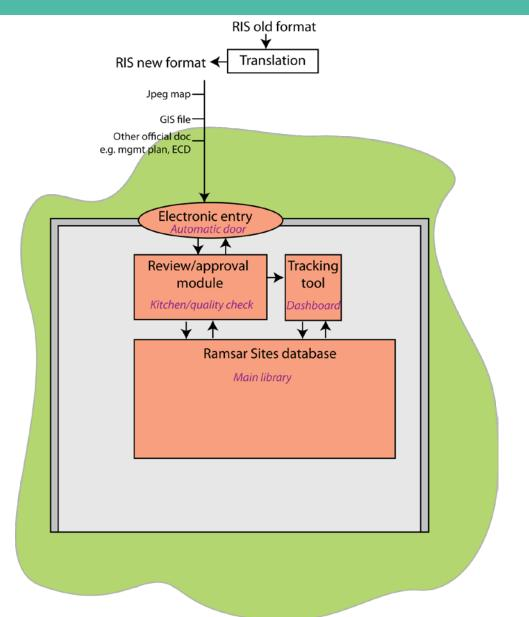












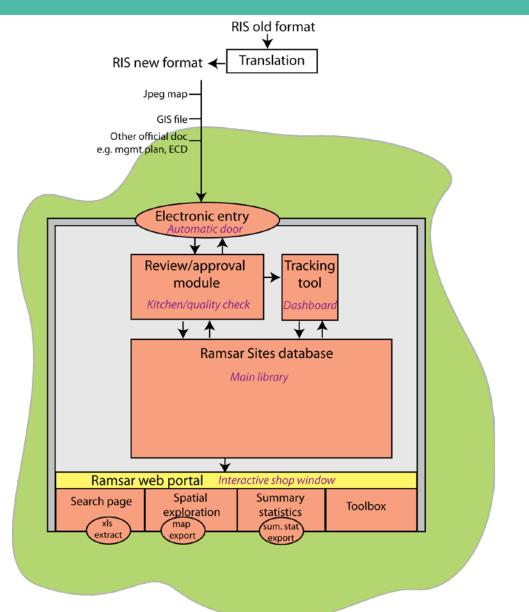
Software/Infrastructure

Building material

Hosting web environment

Building land





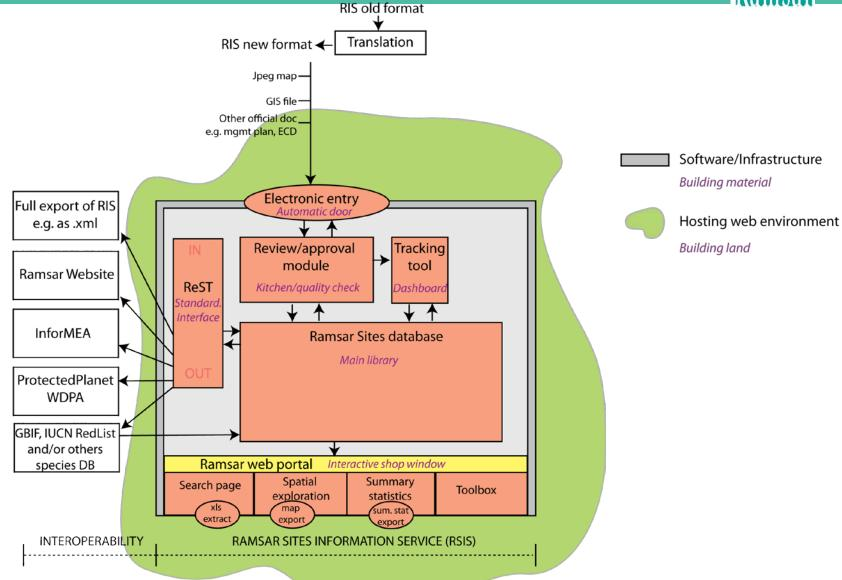
Software/Infrastructure

Building material

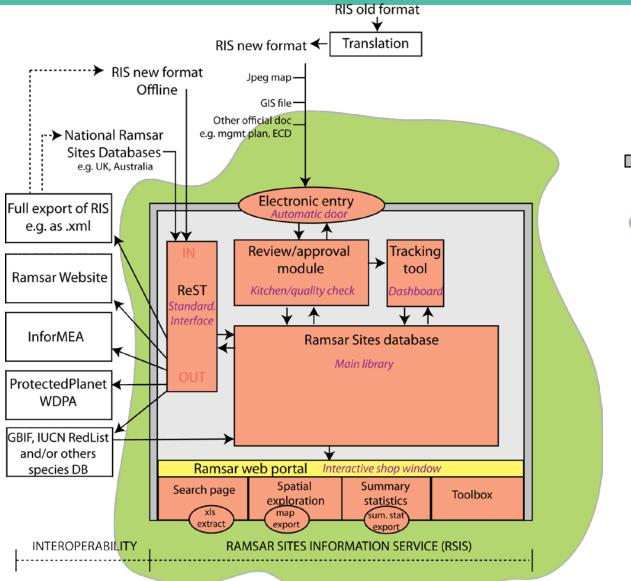
Hosting web environment

Building land









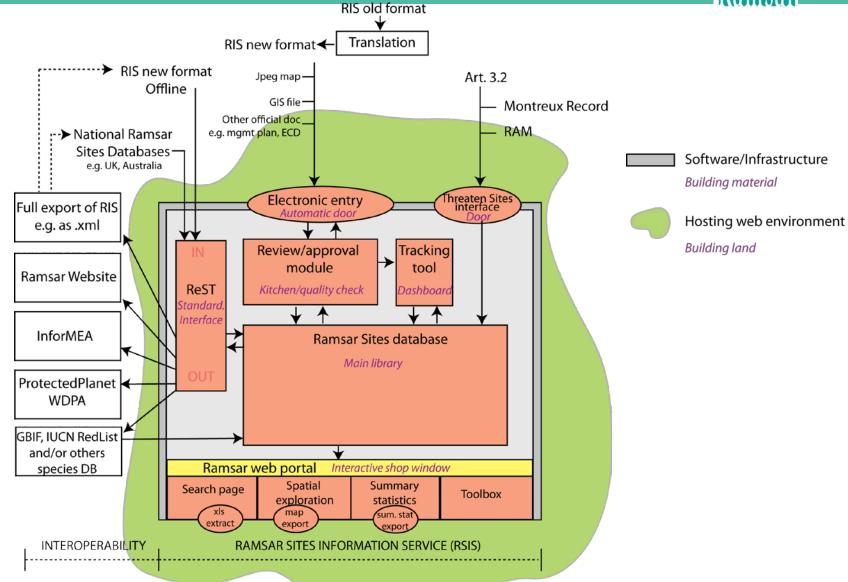
■ Software/Infrastructure

Building material

Hosting web environment

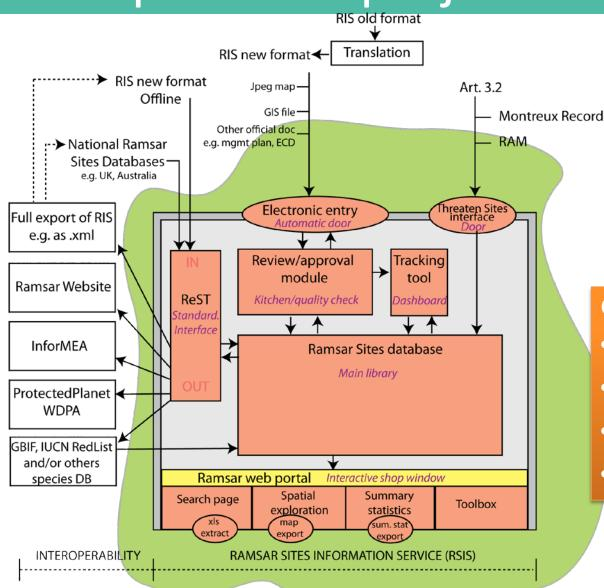
Building land





Scope of the project





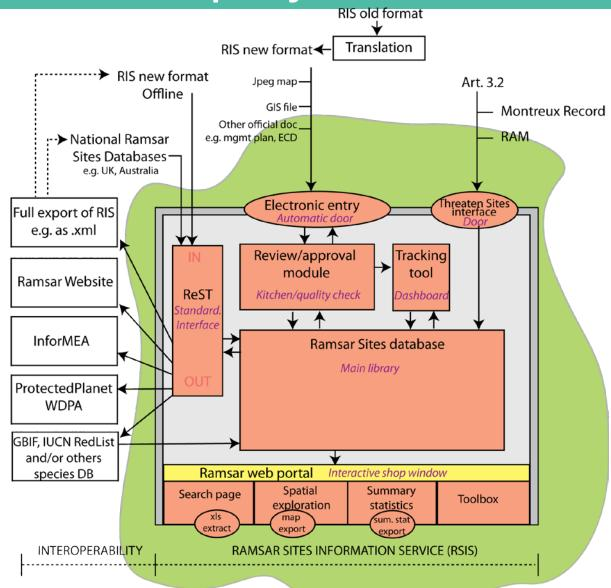
Ramsar Sites designation and update!

OUT OF SCOPE OF THE PROJECT:

- GWOS
- Nat. Inventory DB
- Fine scale management planning
- Ramsar national reports

The project team





Project team:

Ramsar Secretariat

Core leading team:

SG, DSG, FO, RAO

Project manager:

RAO

Implementer:

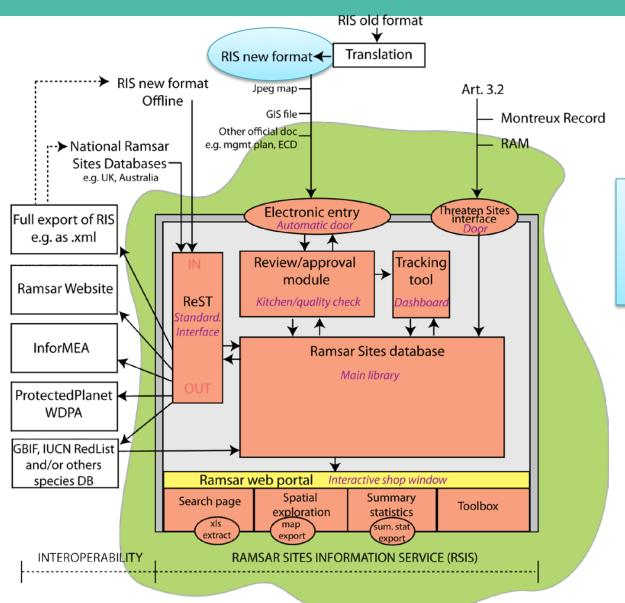
To be defined

WI:

Crucial role

Your decision needed!

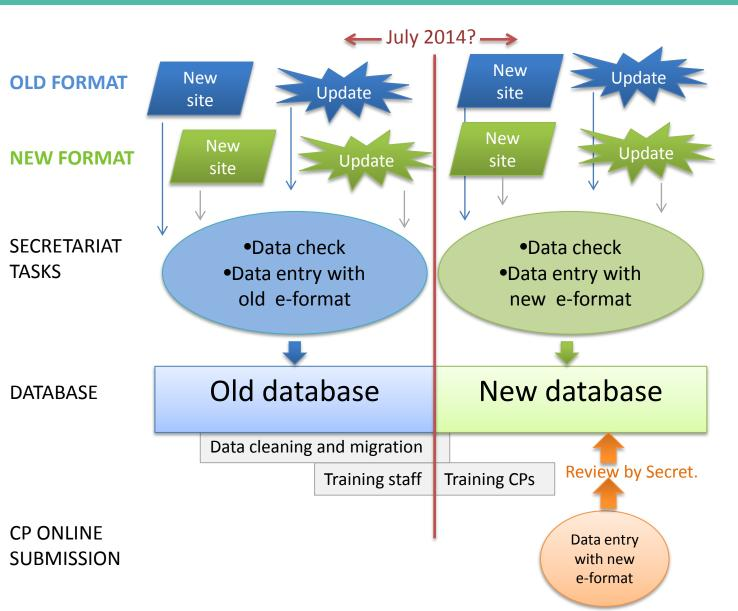




The RIS- version 2012 needs to be finalized this week!

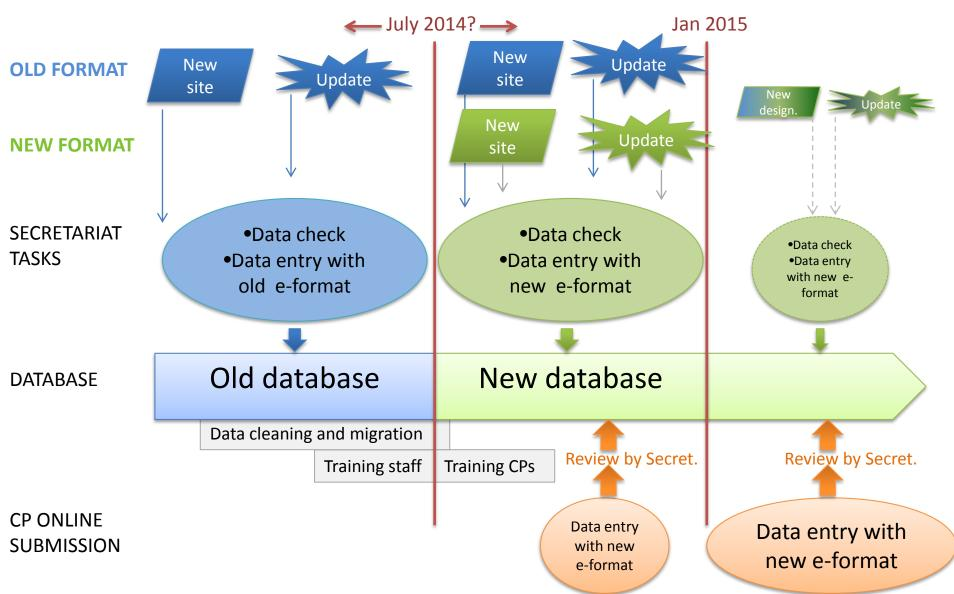
Broad implications for RS process





Broad implications for RS process





Where are we today?



Project definition

- Definition of specifications
- Finalization of cost and additional fundraising

Who?

- Dissemination of the Call for Tenders
- Identification of implementer(s)

RIS- version 2012

- Finalisation of the minor adjustments
- Review of the "database-ability" of the RIS

Implementation phase

- Review/approval module (kitchen)
- Hosting/technology
- Design of the new Ramsar Sites Database (Main library)

Thanks for your attention!



